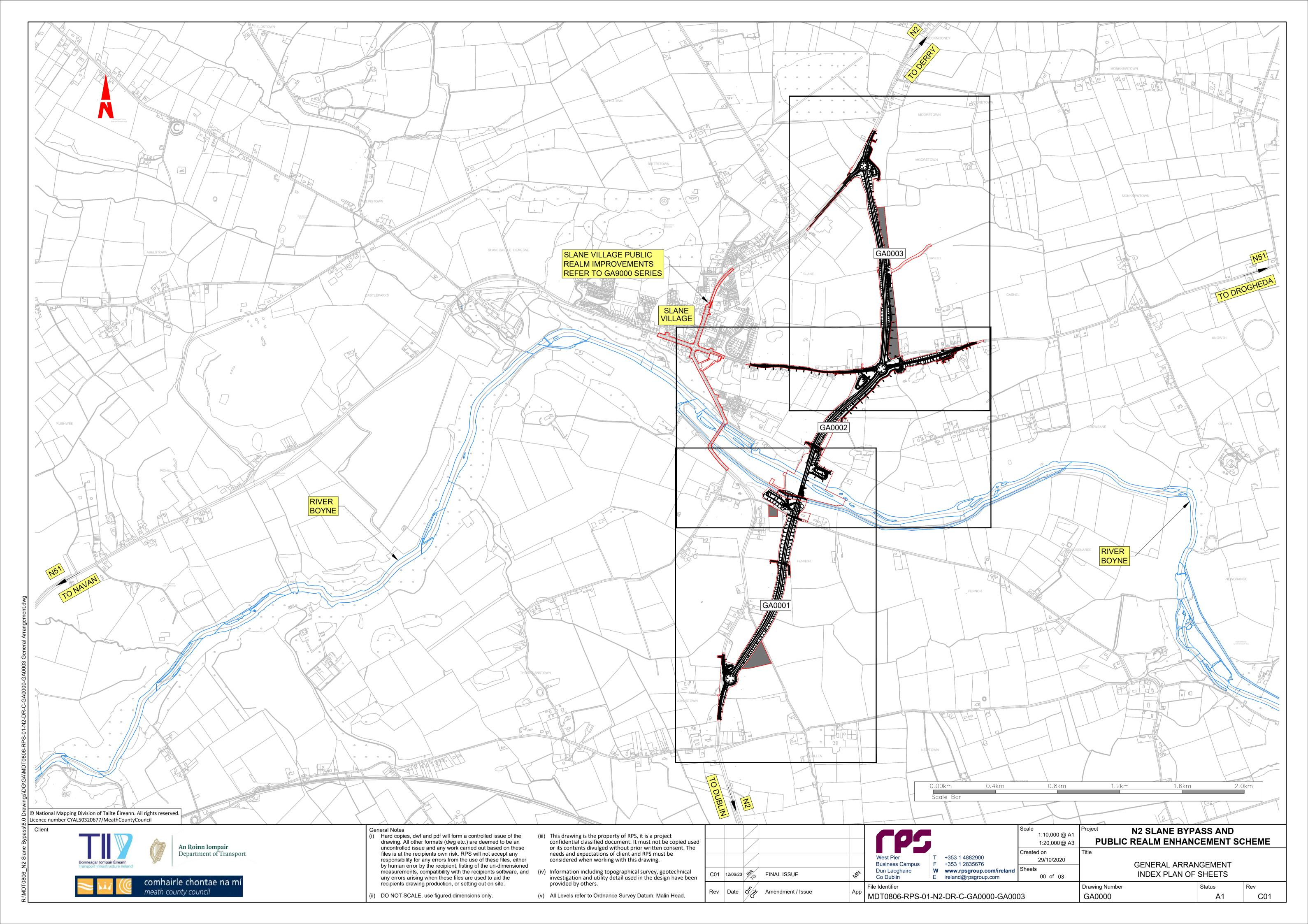
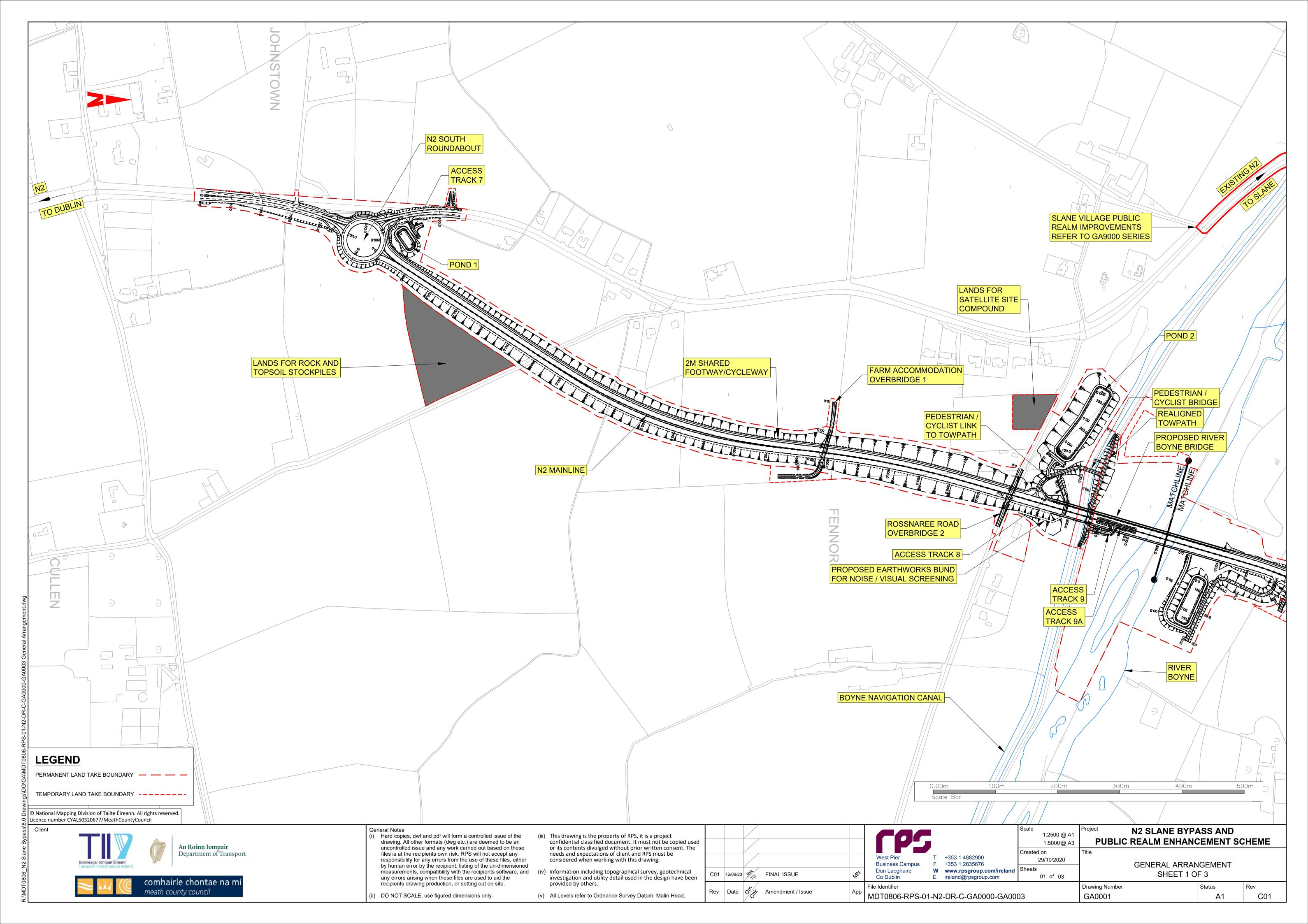
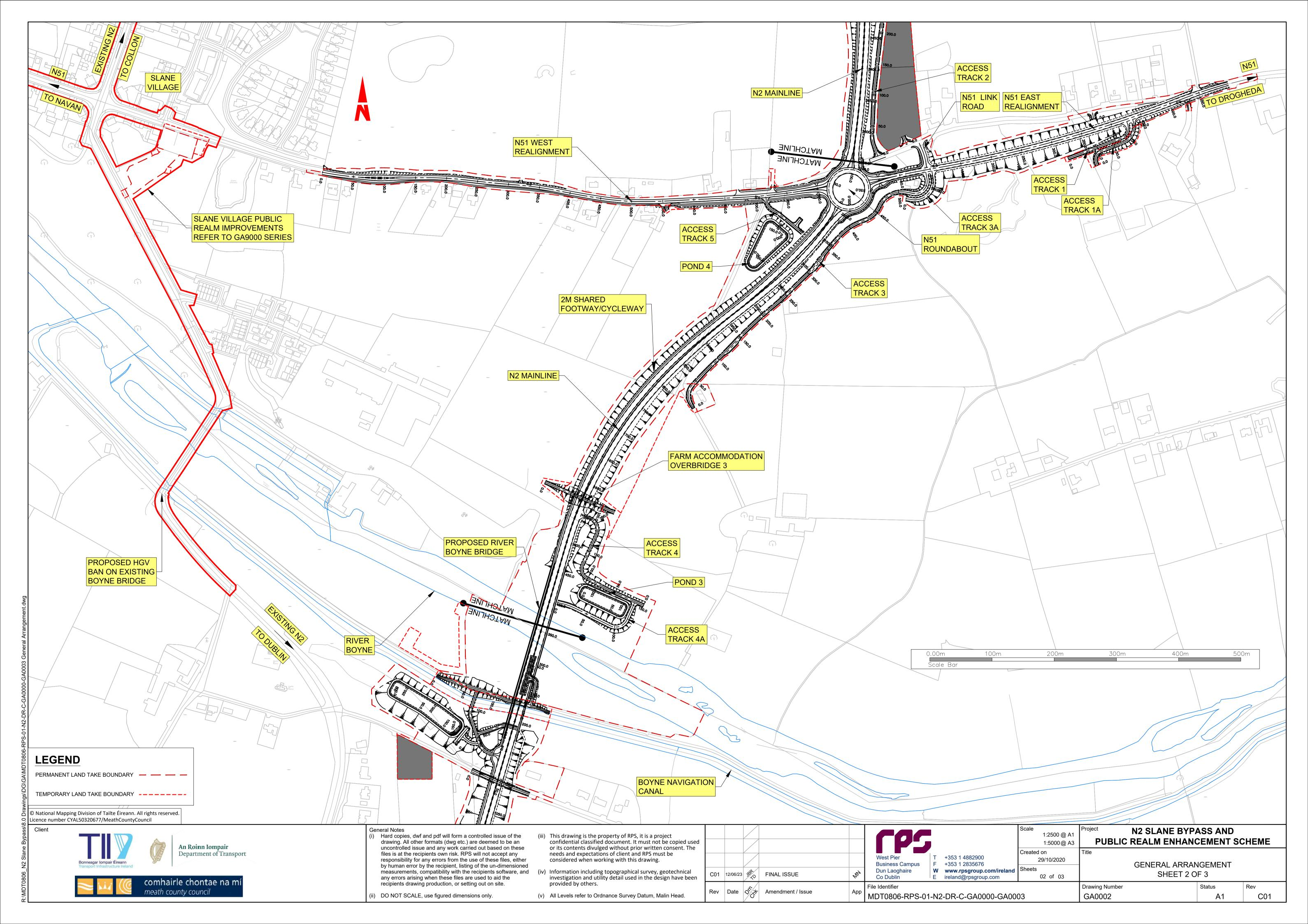
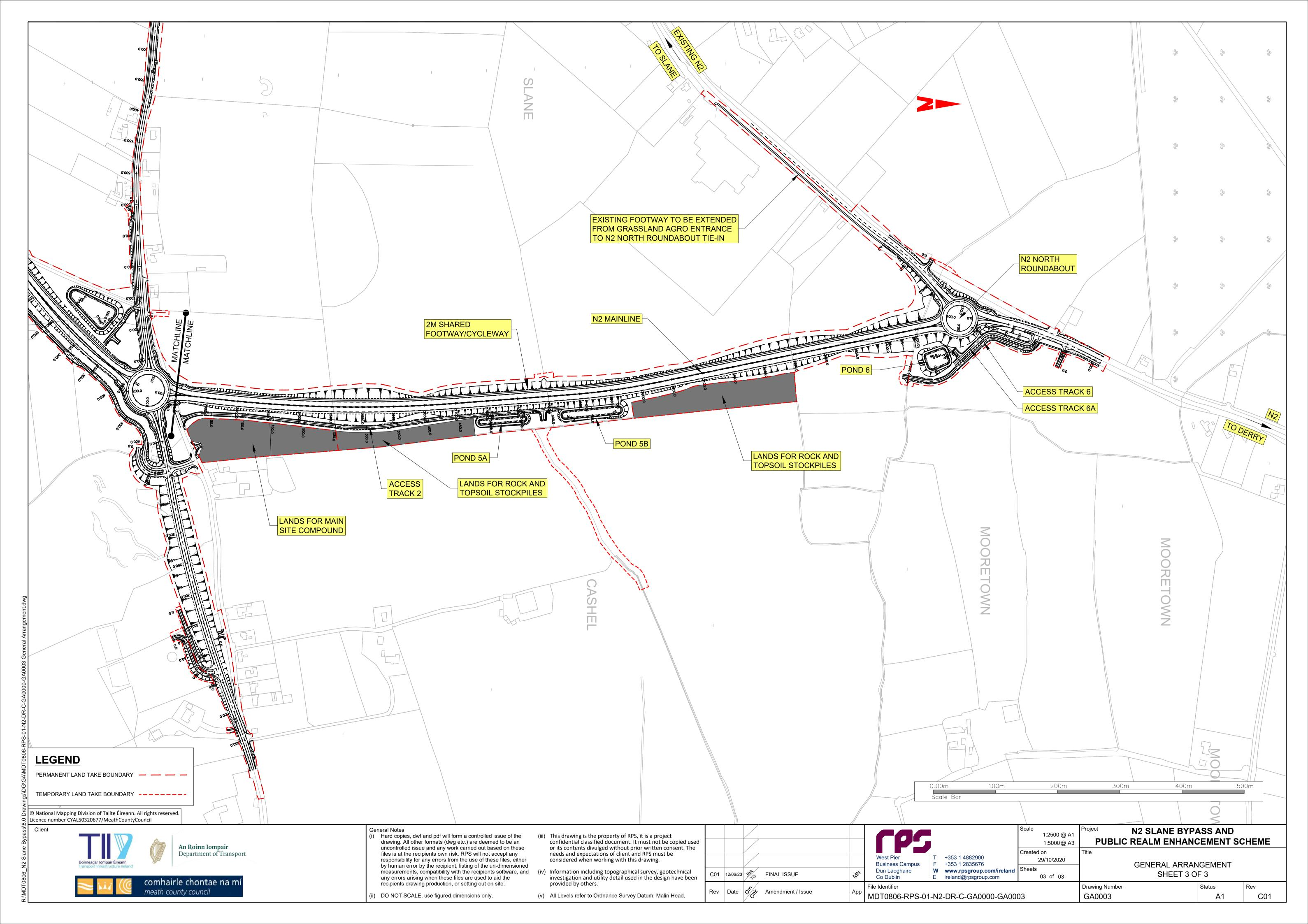
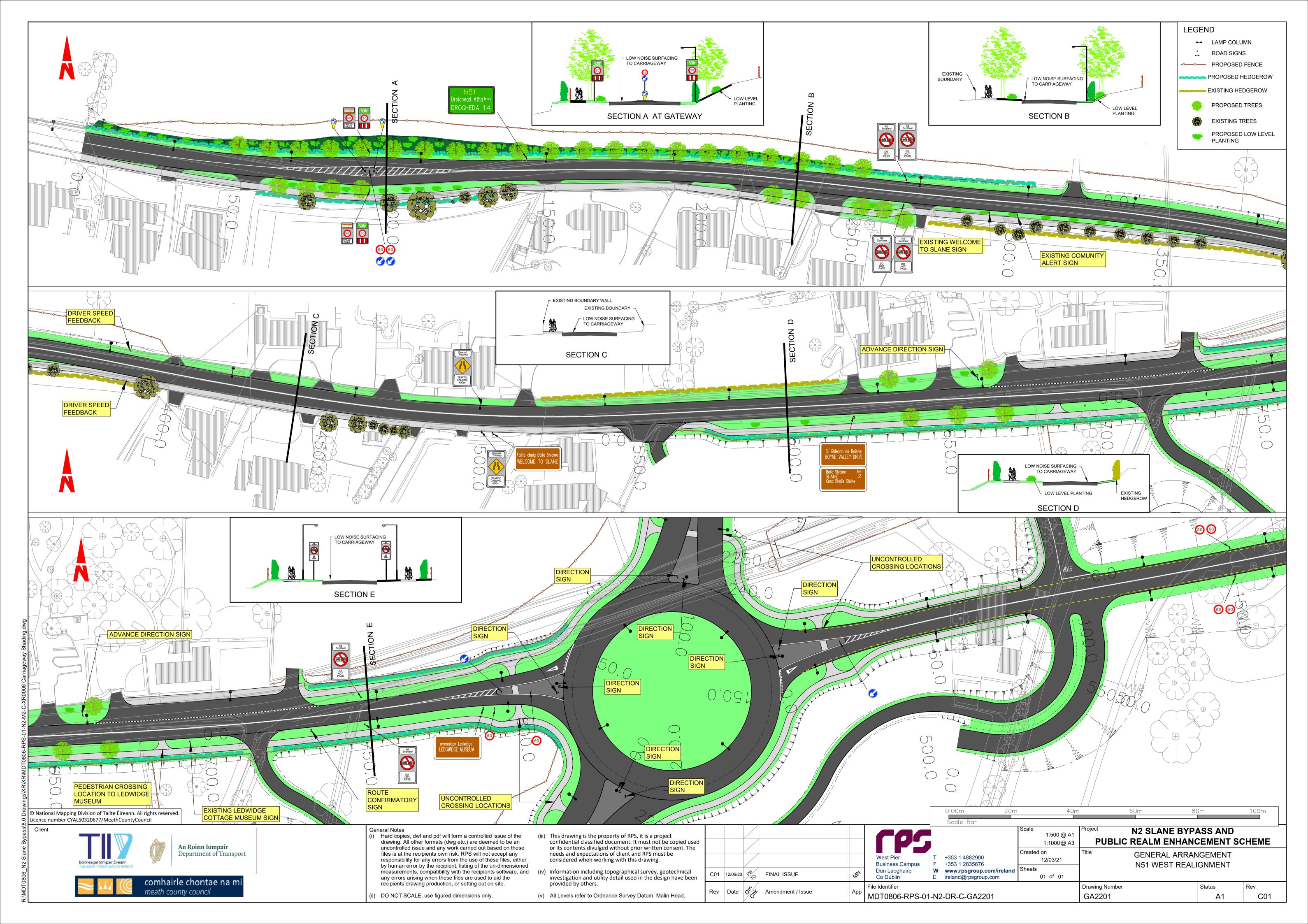
General Arrangement						

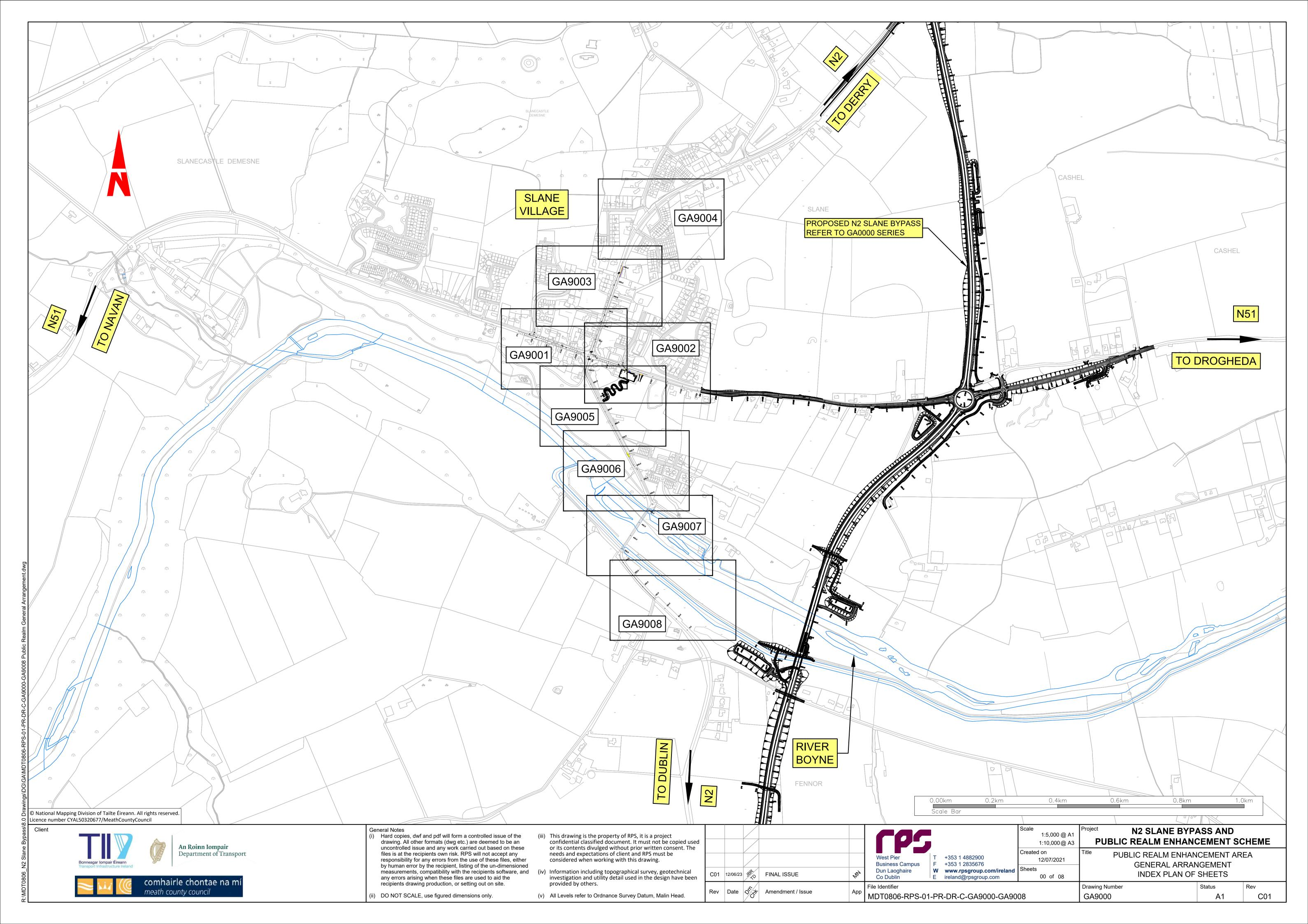


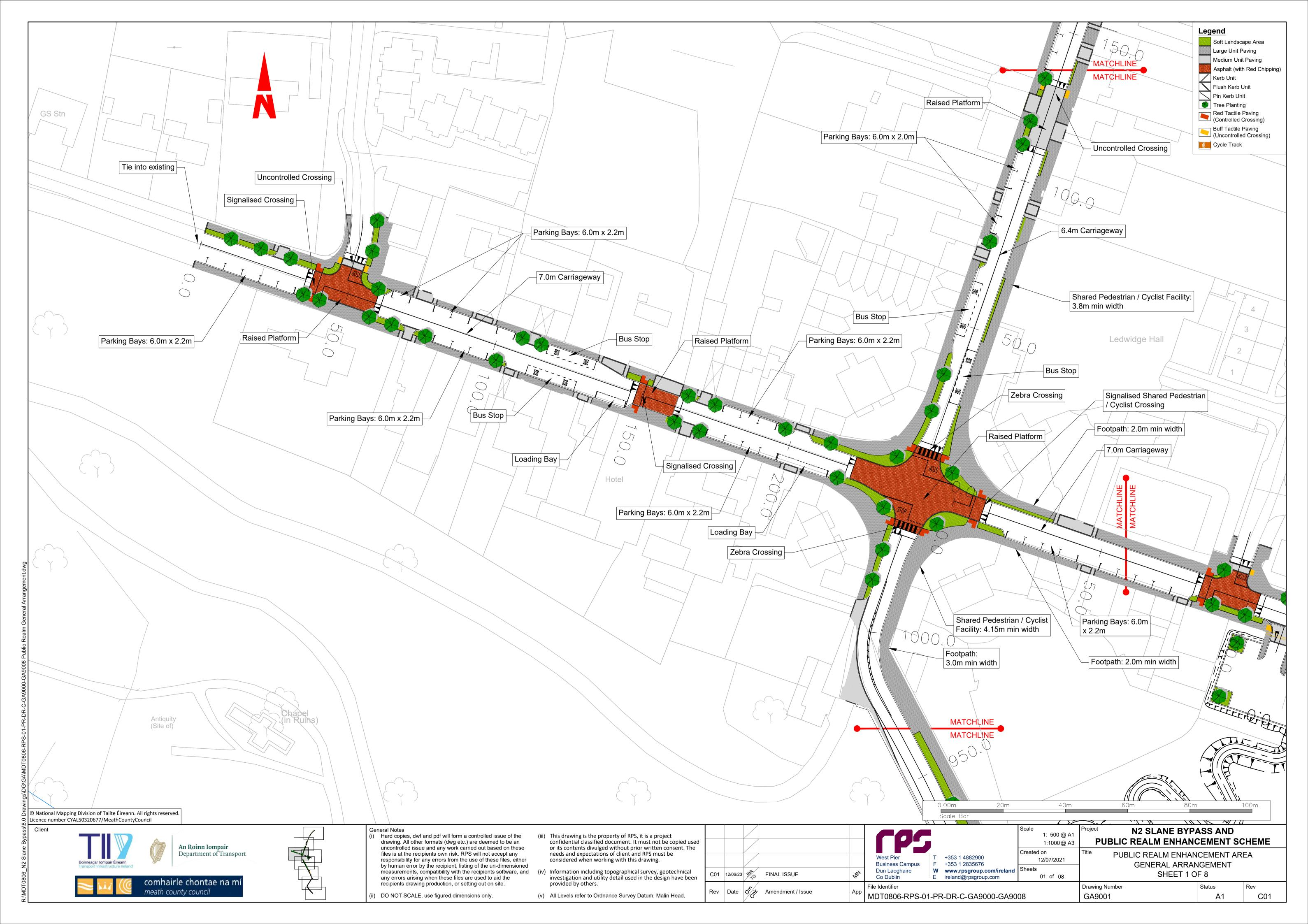


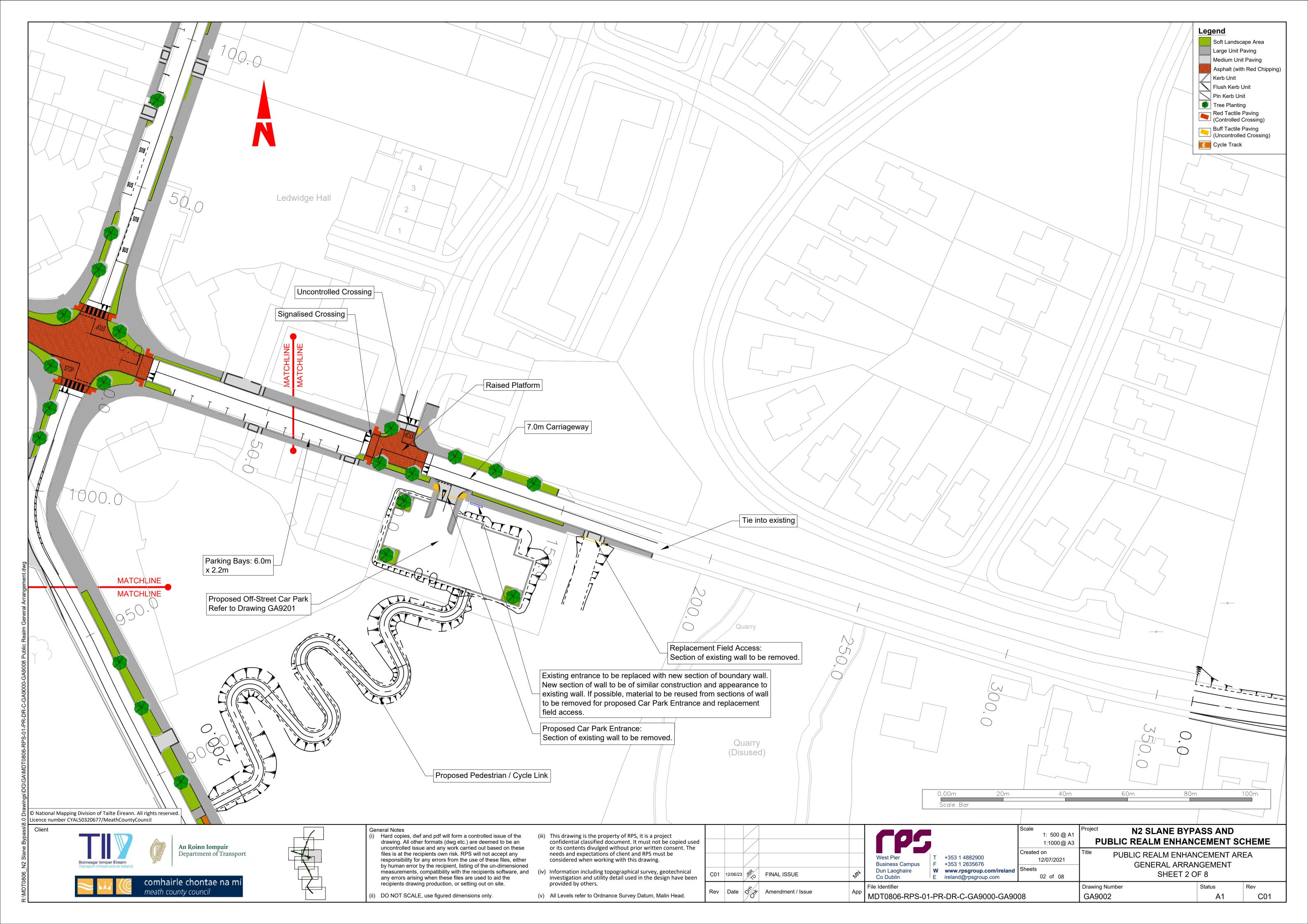


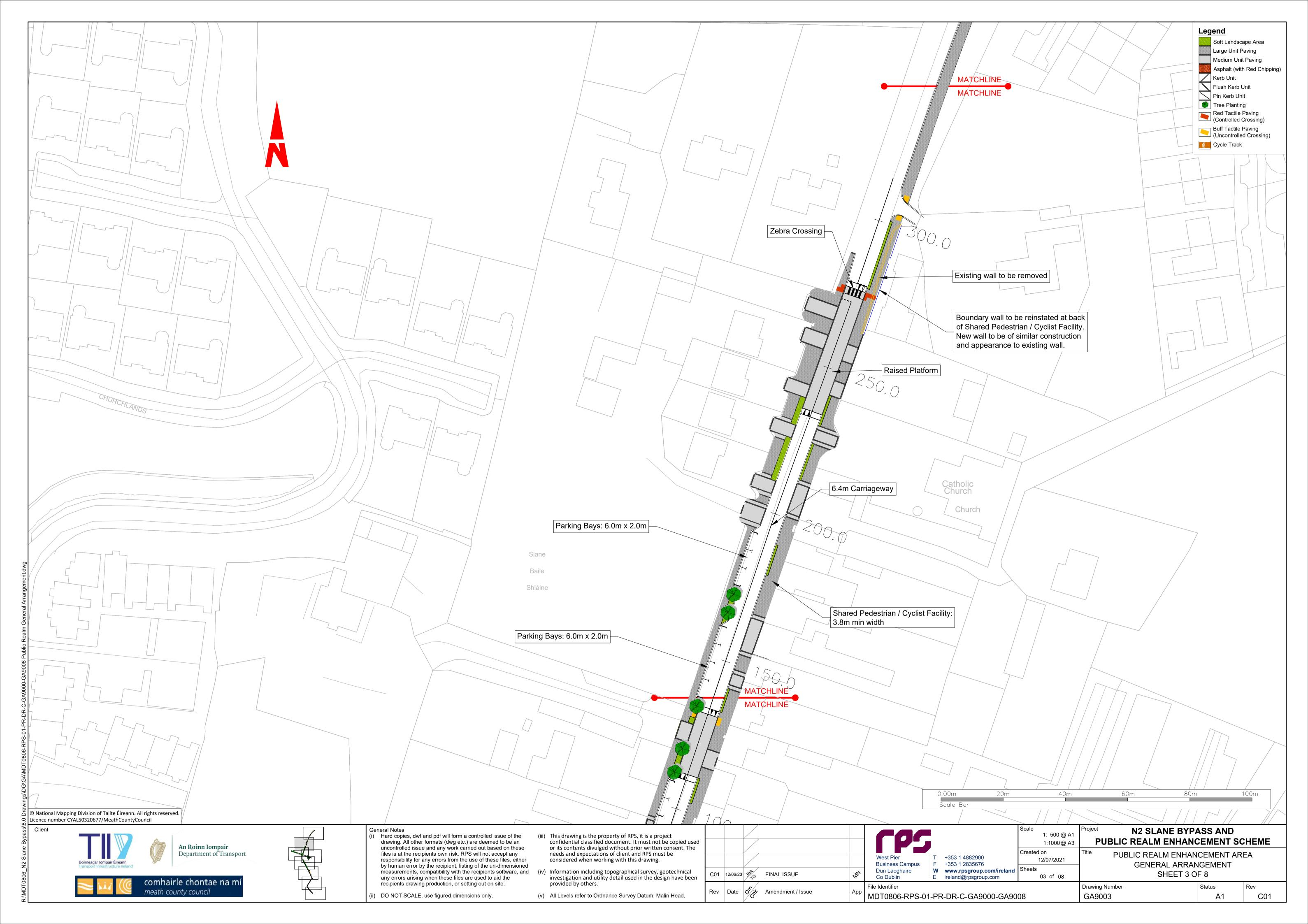


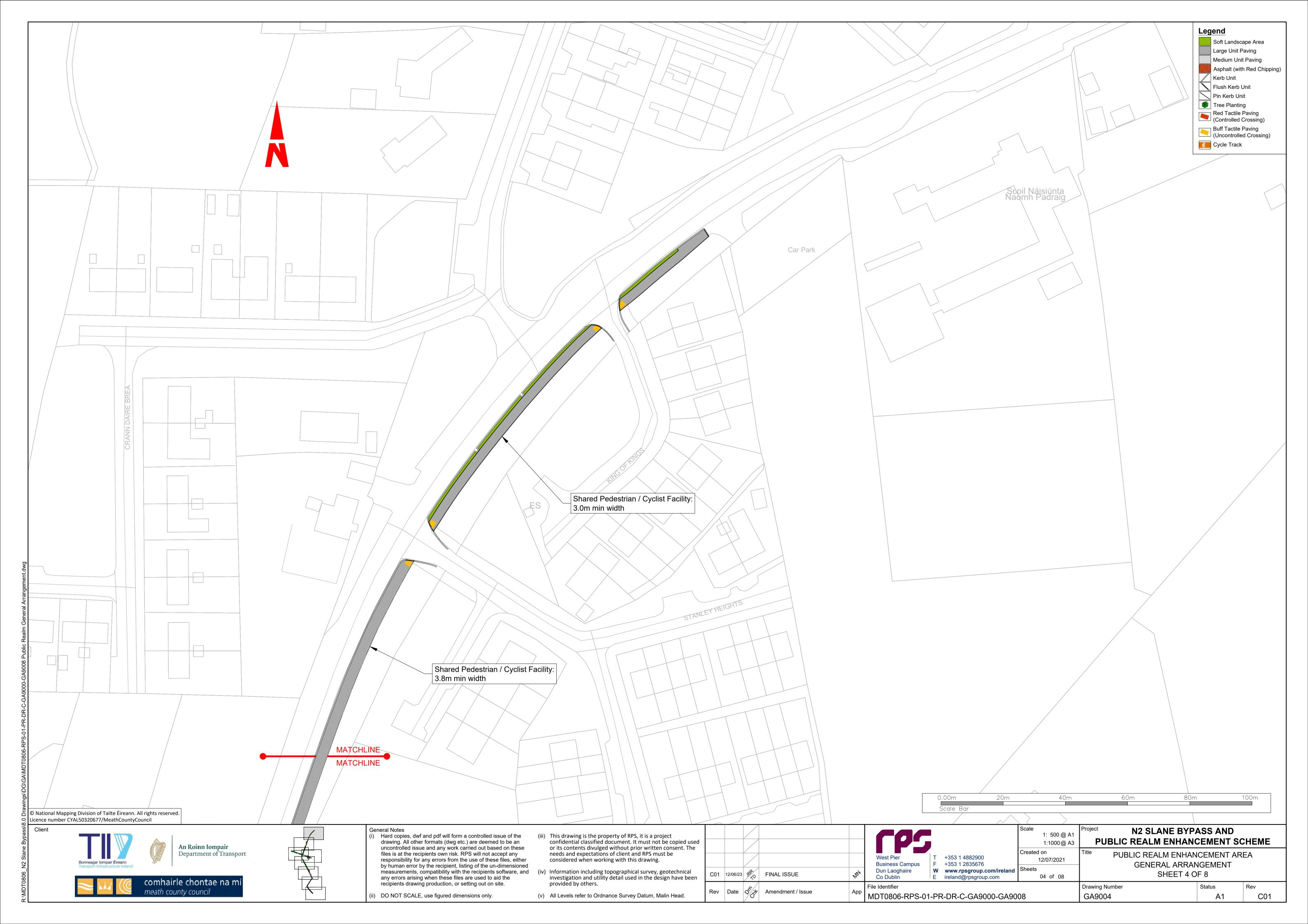


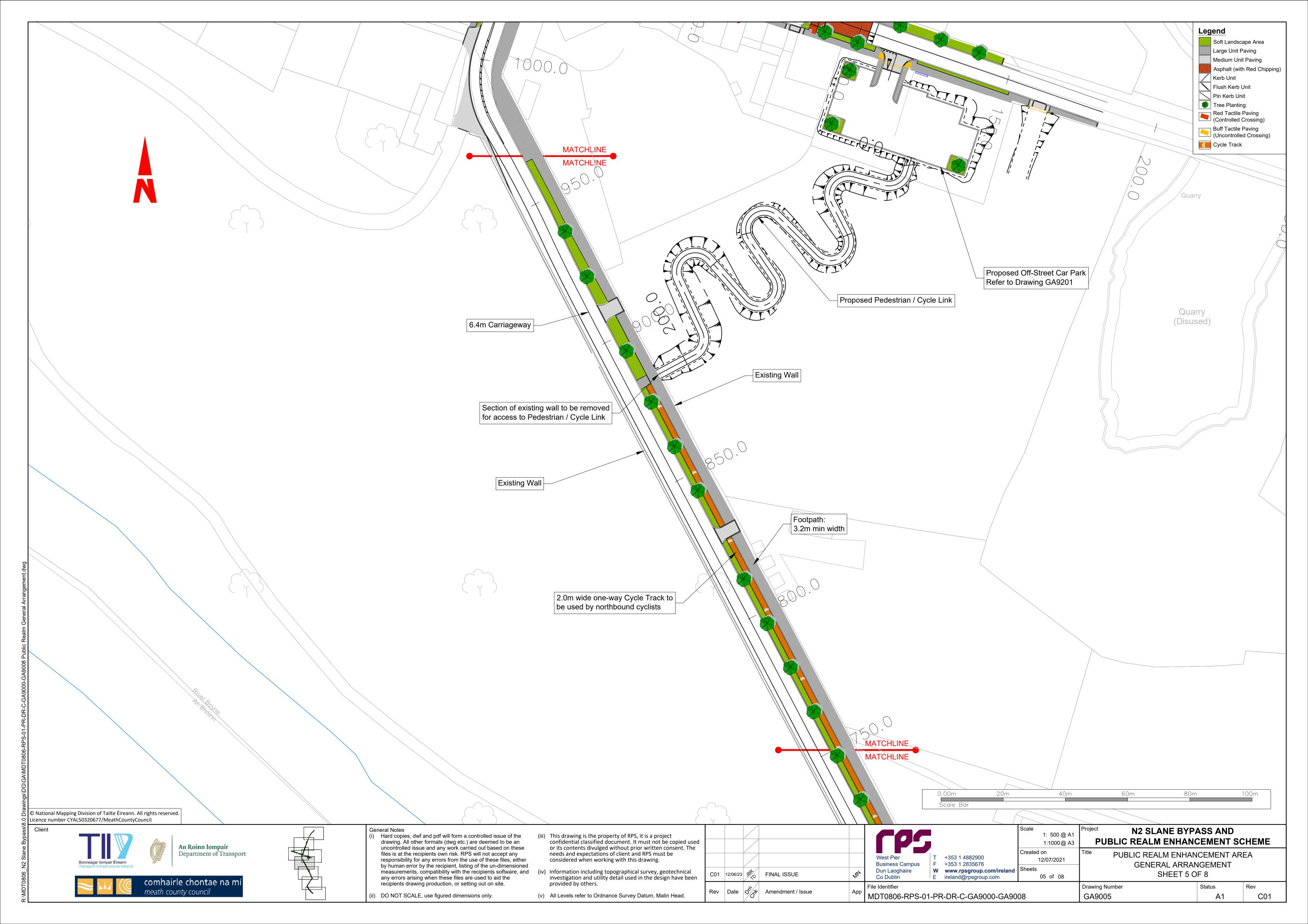


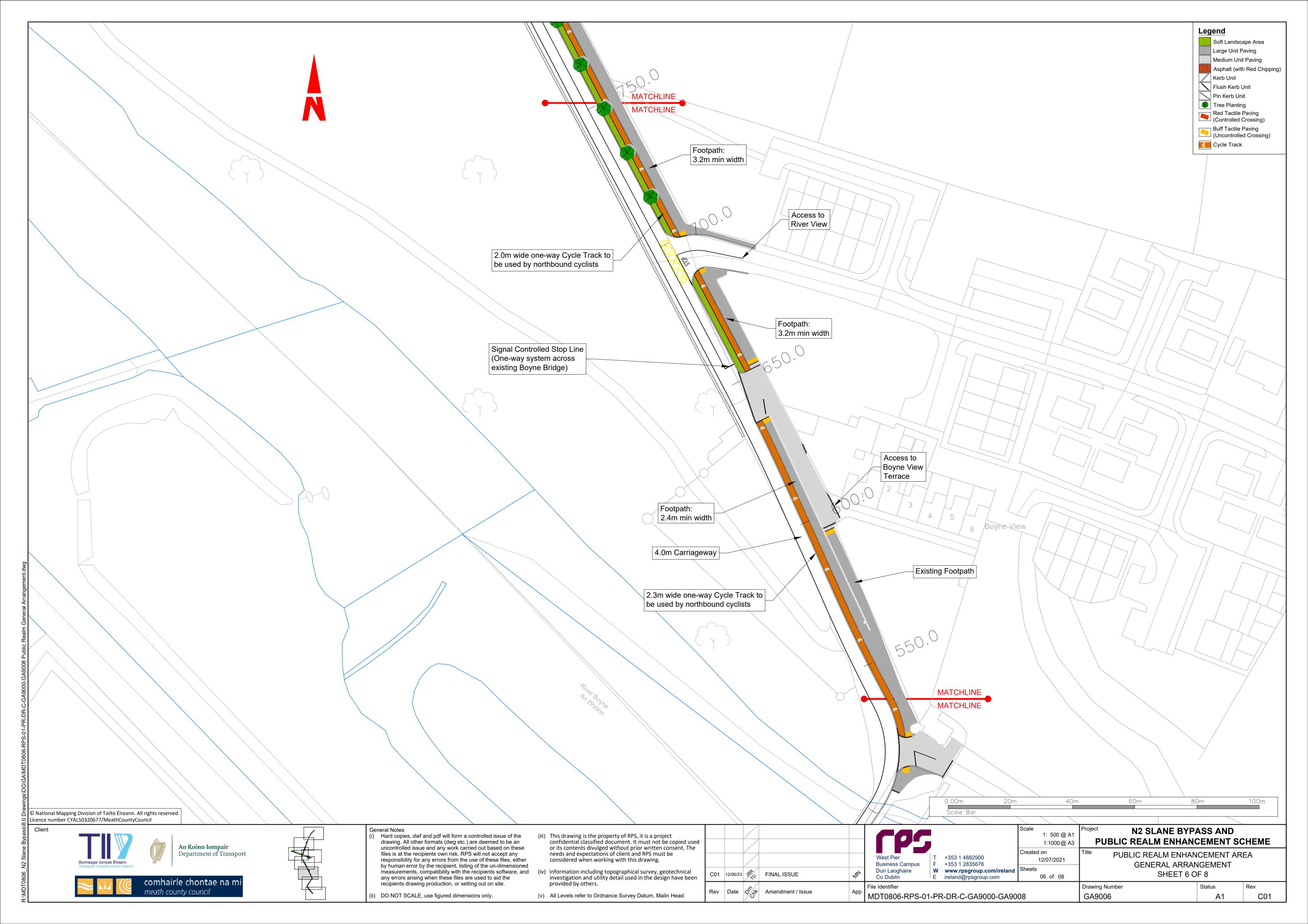


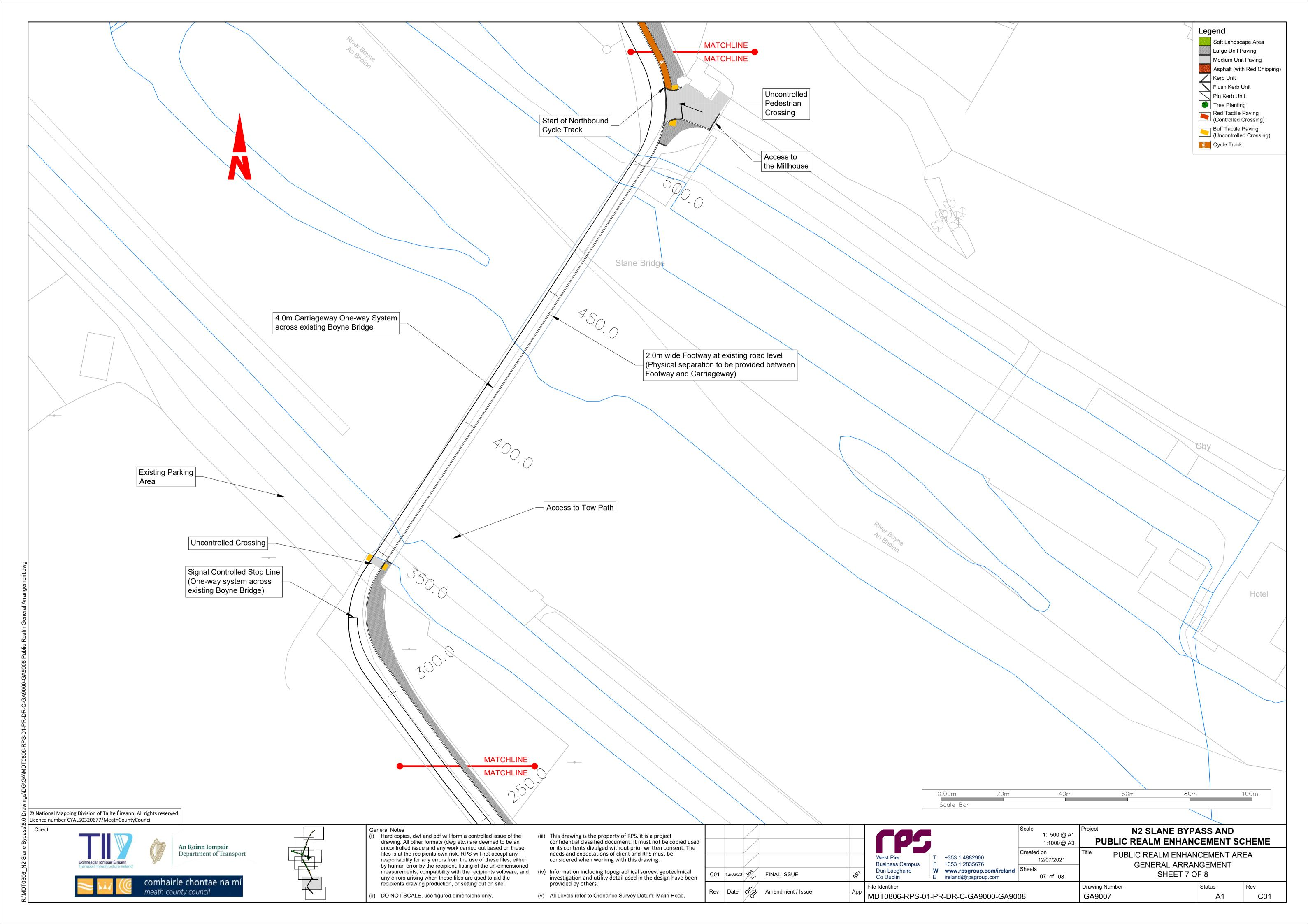


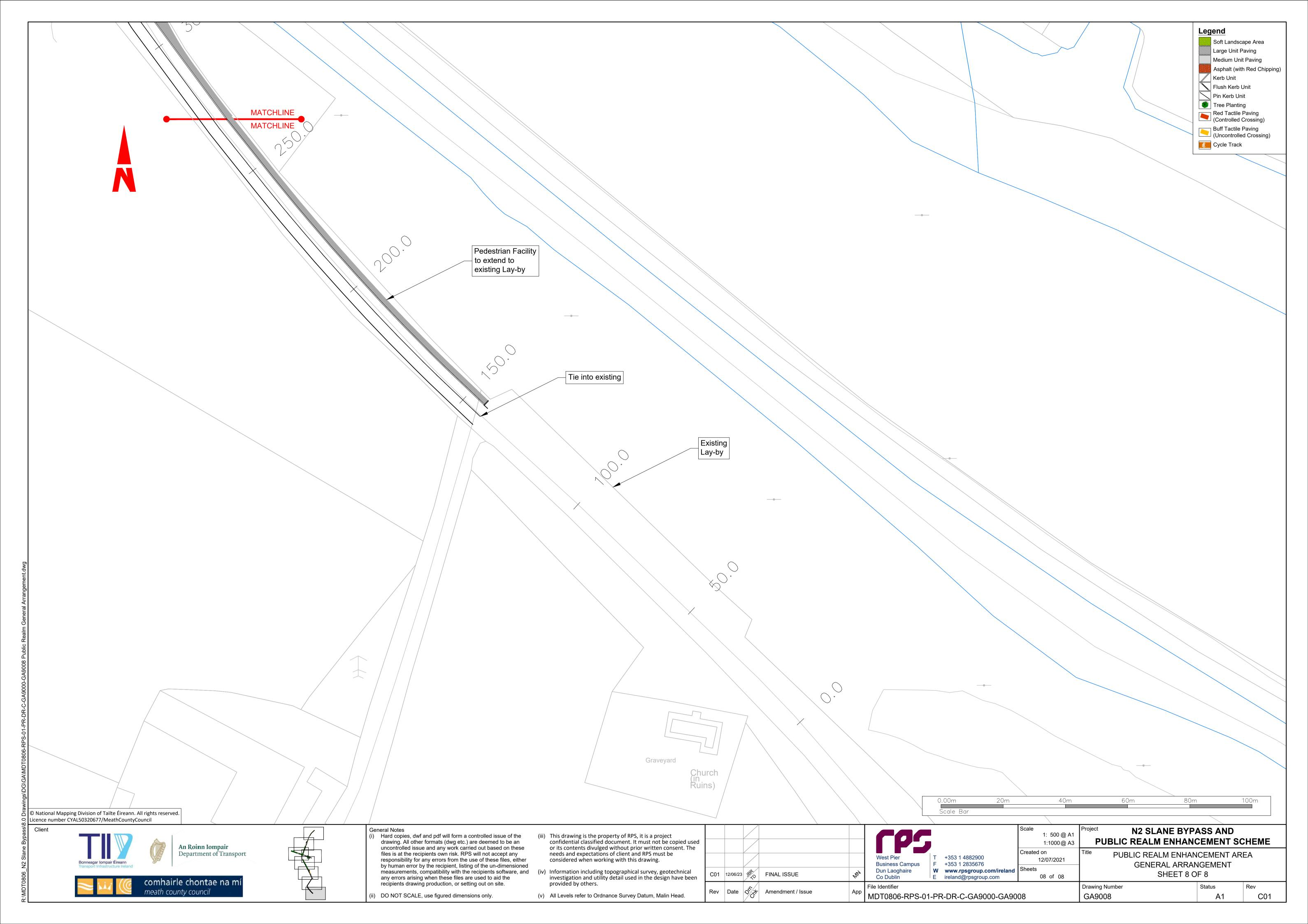


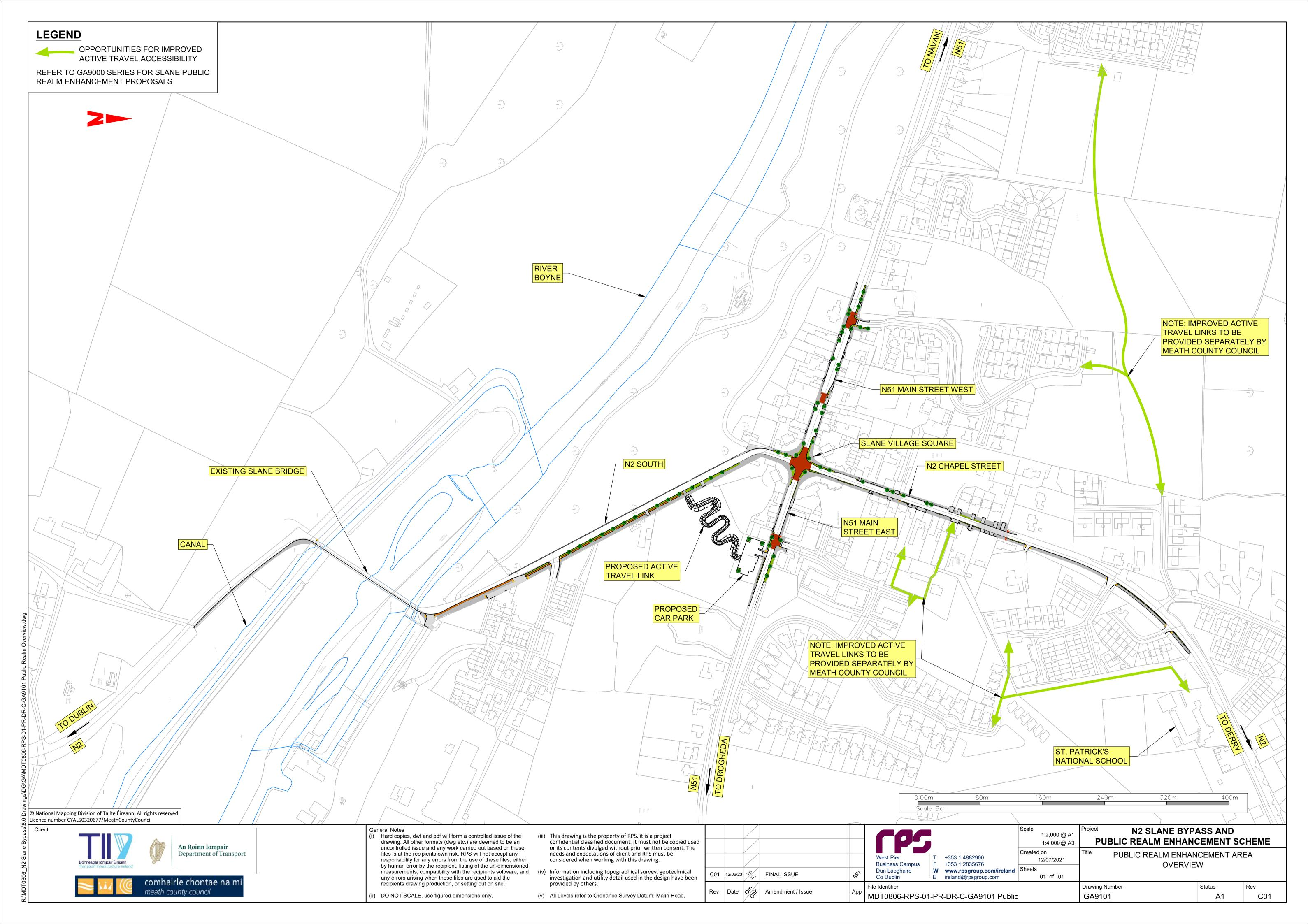


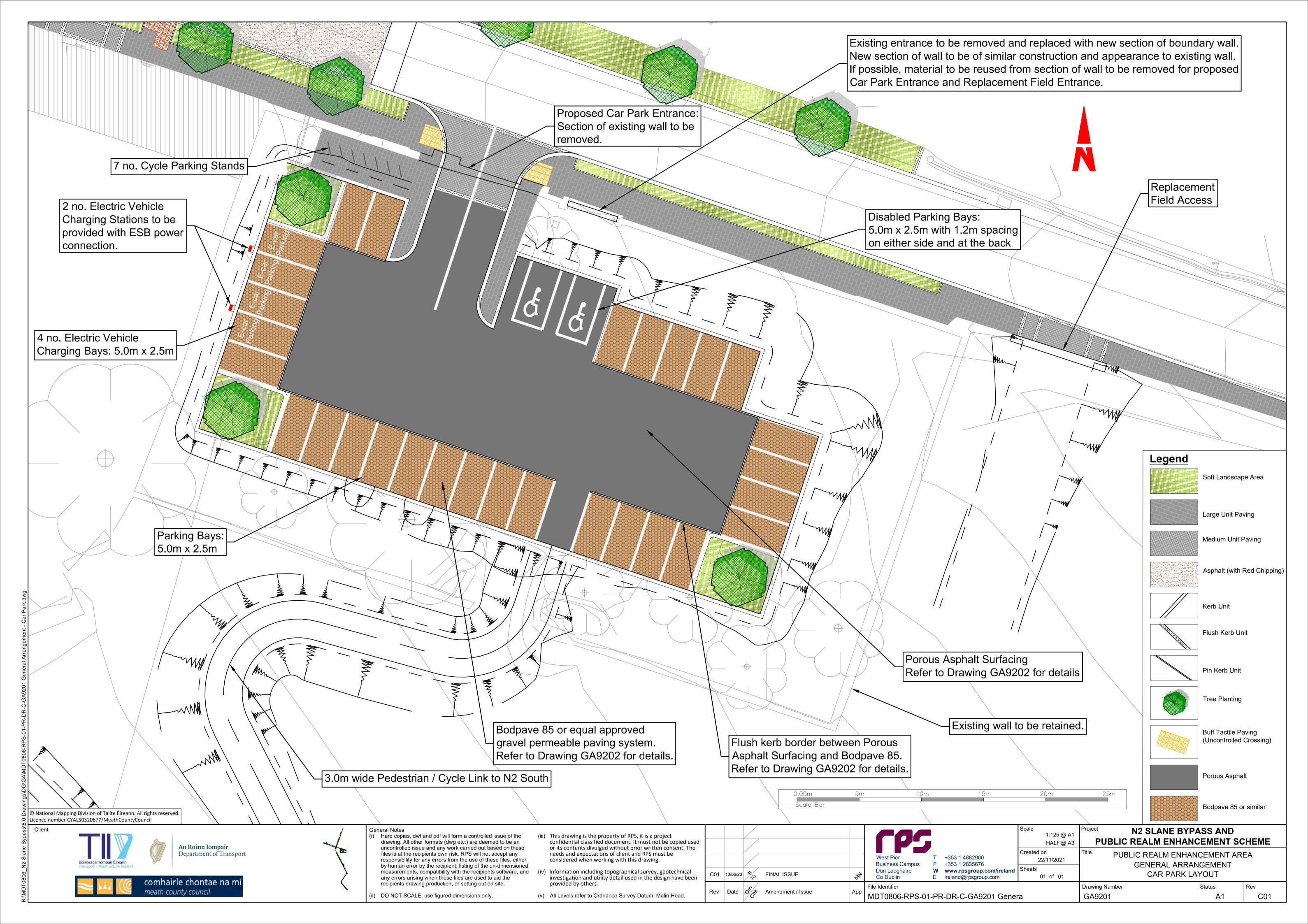












© National Mapping Division of Tailte Éireann. All rights reserved. Licence number CYAL50320677/MeathCountyCouncil





Department of Transport



Hard copies, dwf and pdf will form a controlled issue of the drawing. All other formats (dwg etc.) are deemed to be an uncontrolled issue and any work carried out based on these files is at the recipients own risk. RPS will not accept any by human error by the recipient, listing of the un-dimensioned measurements, compatibility with the recipients software, and measurements arising when these files are used to aid the responsibility for any errors from the use of these files, either recipients drawing production, or setting out on site.

(iii) This drawing is the property of RPS, it is a project confidential classified document. It must not be copied used or its contents divulged without prior written consent. The needs and expectations of client and RPS must be considered when working with this drawing.

C01 13/06/23 5 FINAL ISSUE

T +353 1 4882900 **Business Campus** F +353 1 2835676 W www.rpsgroup.com/ireland Sheets
E ireland@rpsgroup.com Dun Laoghaire Co Dublin

Scale NOT TO SCALE @ A1 NOT TO SCALE@ A3 Created on 22/11/2021 02 of 02

**N2 SLANE BYPASS AND** PUBLIC REALM ENHANCEMENT SCHEME PUBLIC REALM ENHANCEMENT AREA GENERAL ARRANGEMENT CAR PARK PAVEMENT DETAILS

GA9202

Drawing Number

C01

(ii) DO NOT SCALE, use figured dimensions only.

(v) All Levels refer to Ordnance Survey Datum, Malin Head.

Rev Date S Amendment / Issue

File Identifier MDT0806-RPS-01-PR-DR-C-GA9201 Genera