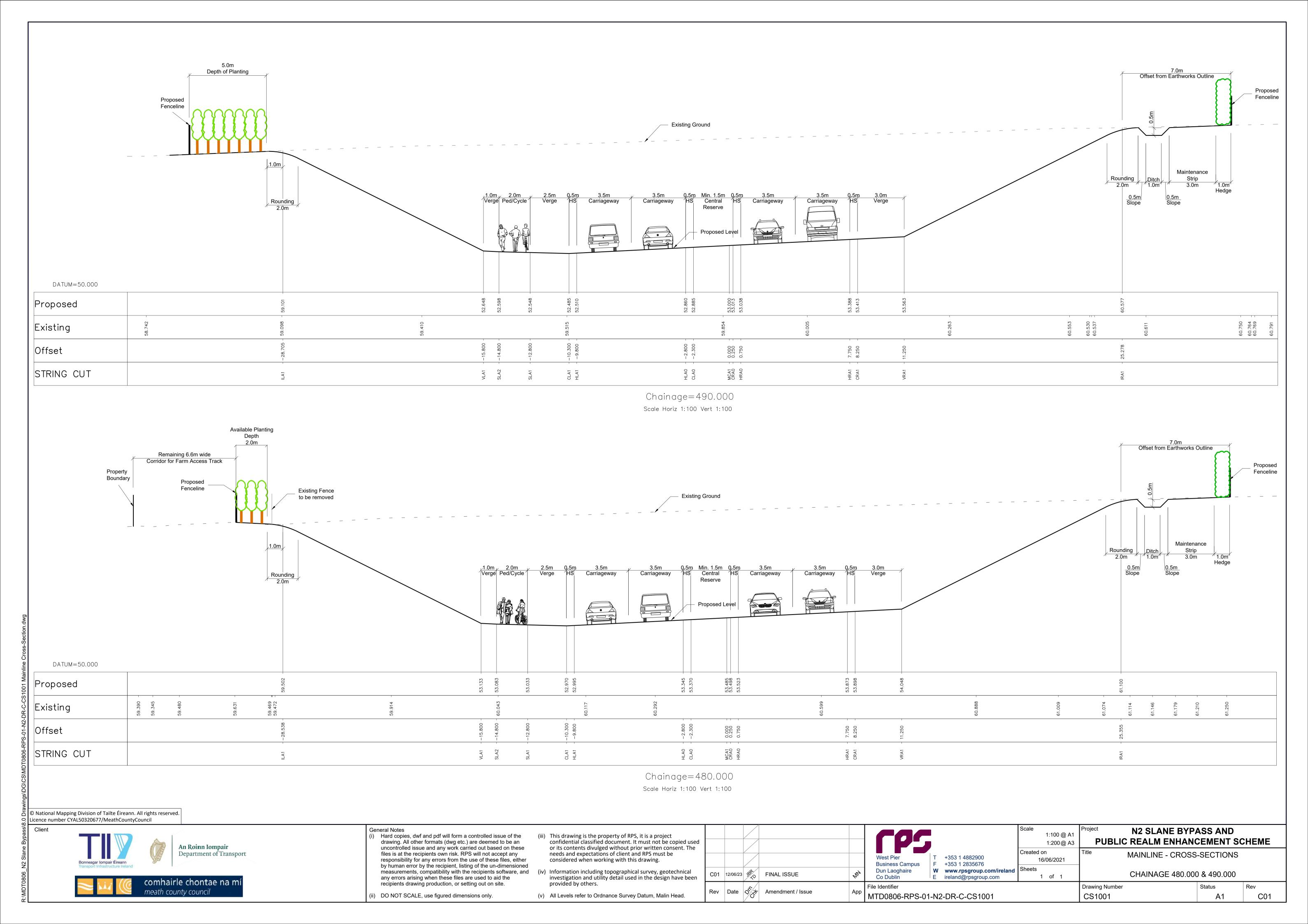
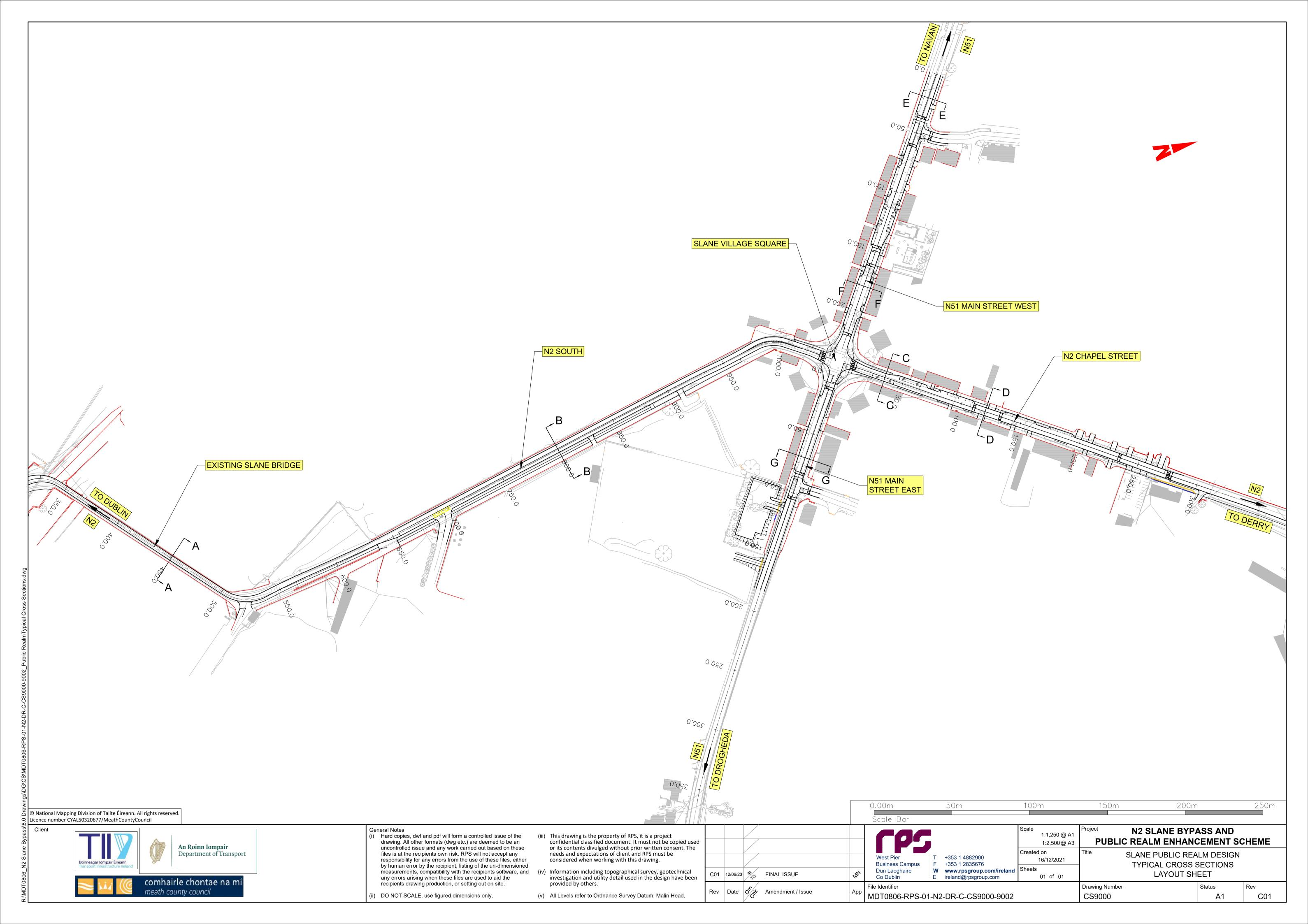

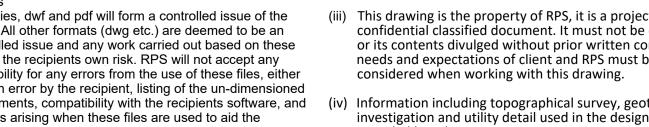
Cross Sections			

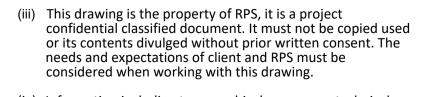













ed nd	(iv)	Information including topographical survey, geotechnical investigation and utility detail used in the design have been provided by others.



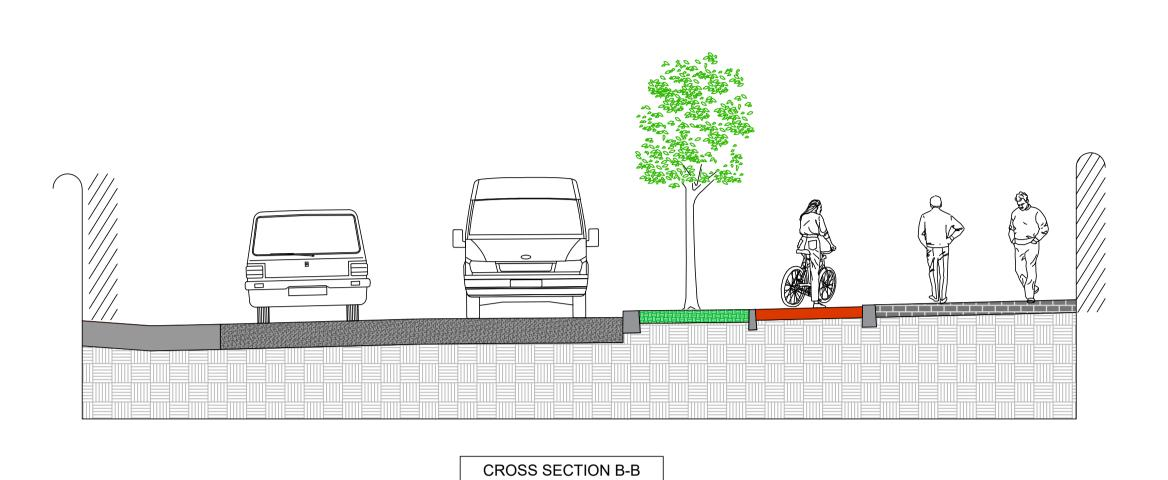


T +353 1 4882900 F +353 1 2835676

AS SHOWN @ A1 Created on 16/12/2021

TYPICAL CROSS SECTIONS (SHEET 1 OF 2)

N2 SLANE BYPASS AND PUBLIC REALM ENHANCEMENT SCHEME SLANE PUBLIC REALM DESIGN W www.rpsgroup.com/ireland Sheets
E ireland@rpsgroup.com



3.20m

CARRIAGEWAY

2.00m

LANDSCAPE

ONE-WAY CYCLE TRACK

2.00m

3.20m

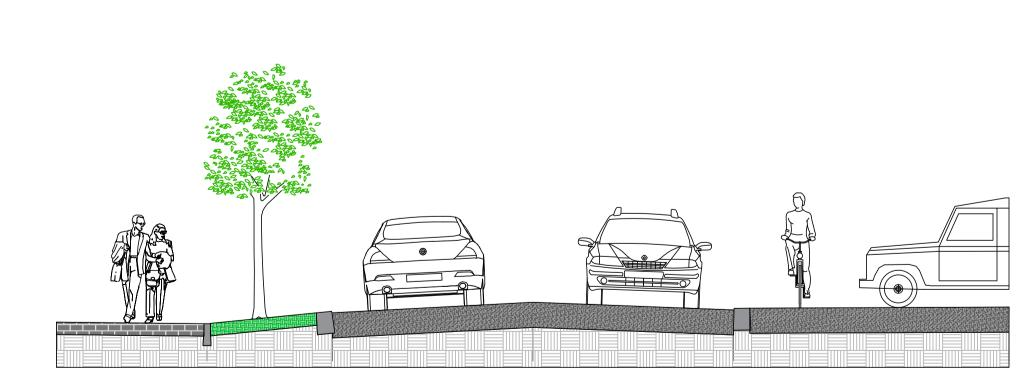
FOOTPATH

3.20m

CARRIAGEWAY

2.41m	2.00m	3.20m	3.20m	4.40m
<u>Z.41111</u>	2.00111	J.ZUIII	y 3.20111	7.40111
FOOTPATH	LANDSCAPE	CARRIAGEWAY	CARRIAGEWAY	ENTRANCE

Scale 1:50@A1, 1:100@A3



CROSS SECTION D-D Scale 1:50@A1, 1:100@A3

(ONE-WAY)

HARD STRIP

4.00m

CARRIAGEWAY

EXISTING EXISTING BRIDGE -PARAPET BRIDGE PARAPET CROSS SECTION A-A

Scale 1:50@A1, 1:100@A3

2.00m

FOOTPATH

2.56m 2.00m 3.20m FOOTPATH LANDSCAPE CARRIAGEWAY CARRIAGEWAY/ ON-LINE **BUS STOP** SHARED PEDESTRIAN /

CROSS SECTION C-C Scale 1:50@A1, 1:100@A3

© National Mapping Division of Tailte Éireann. All rights reserved.

(i) Hard copies, dwf and pdf will form a controlled issue of the drawing. All other formats (dwg etc.) are deemed to be an uncontrolled issue and any work carried out based on these files is at the recipients own risk. RPS will not accept any responsibility for any errors from the use of these files, either by human error by the recipient, listing of the un-dimensioned measurements, compatibility with the recipients software, and any errors arising when these files are used to aid the

(ii) DO NOT SCALE, use figured dimensions only.

CYCLIST FACILITY

(v) All Levels refer to Ordnance Survey Datum, Malin Head.

Rev Date Amendment / Issue


File Identifier

MDT0806-RPS-01-N2-DR-C-CS9000-9002

Drawing Number CS9001

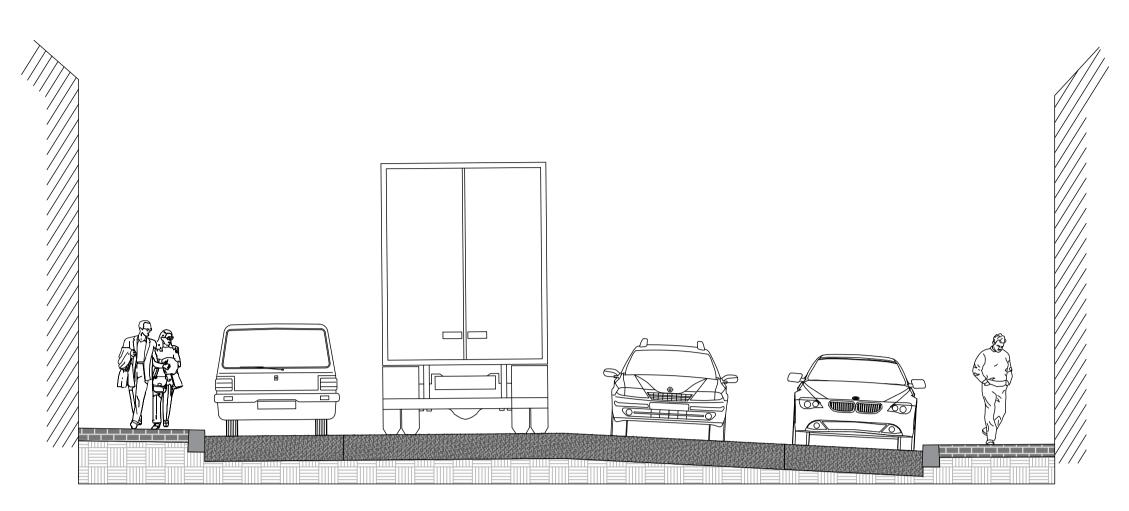
Rev C01

2.00m	₂ .20m	3.50m	3.50m	₂ .20m	2.09m
FOOTPATH	PARKING BAY	CARRIAGEWAY	CARRIAGEWAY	PARKING BAY	FOOTPATH



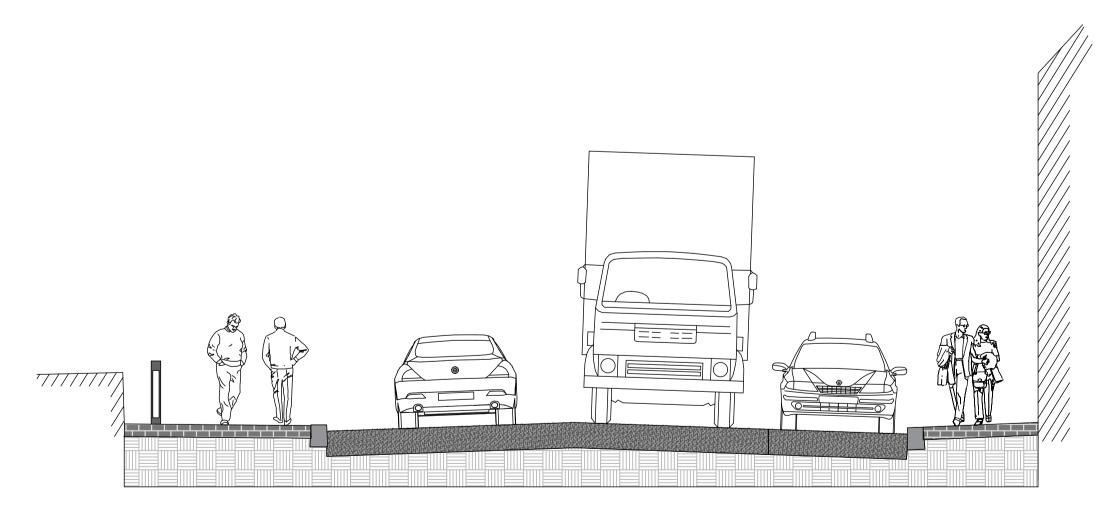
CROSS SECTION E-E

Scale 1:50@A1, 1:100@A3



CROSS SECTION F-F

	3.20m	,3.50m	3.50m	2.20m	2.10m	¥
,						
,	FOOTPATH	CARRIAGEWAY	CARRIAGEWAY	PARKING BAY	FOOTPATH	



CROSS SECTION G-G Scale 1:50@A1, 1:100@A3

© National Mapping Division of Tailte Éireann. All rights reserved. Licence number CYAL50320677/MeathCountyCouncil







- (i) Hard copies, dwf and pdf will form a controlled issue of the drawing. All other formats (dwg etc.) are deemed to be an uncontrolled issue and any work carried out based on these files is at the recipients own risk. RPS will not accept any responsibility for any errors from the use of the second by human error by the recipient, listing of the un-dimensioned measurements, compatibility with the recipients software, and any errors arising when these files are used to aid the recipients drawing production, or setting out on site.

 (iv) Information including topographical survey, geotechnical investigation and utility detail used in the design have been provided by others. responsibility for any errors from the use of these files, either
 - (iii) This drawing is the property of RPS, it is a project confidential classified document. It must not be copied used or its contents divulged without prior written consent. The needs and expectations of client and RPS must be considered when working with this drawing.

C01	12/06/23	BO	FINAL ISSUE	nn ²	
		\$			F

CPS		
West Pier	Т	+3
Business Campus	F	+3
Dun Laoghaire	W	wv
Co Dublin	Е	ire

353 1 4882900 353 1 2835676 www.rpsgroup.com/ireland Sheets eland@rpsgroup.com

AS SHOWN @ A1 Created on 16/12/2021

N2 SLANE BYPASS AND

PUBLIC REALM ENHANCEMENT SCHEME SLANE PUBLIC REALM DESIGN TYPICAL CROSS SECTIONS

(SHEET 2 OF 2)

Drawing Number File Identifier Rev Rev Date Amendment / Issue App MDT0806-RPS-01-N2-DR-C-CS9000-9002 CS9002 C01 (ii) DO NOT SCALE, use figured dimensions only. (v) All Levels refer to Ordnance Survey Datum, Malin Head.